HOWGATE CONSERVATION AREA



Midlothian Strategic Services Fairfield House 8 Lothian Road Dalkeith EH22 3ZN Tel: 0131 271 3473 Fax: 0131 271 3239 www.midlothian.gov.uk

Howgate

CONTENTS

Preface	Page 3
Planning Context	Page 4
Location and Population	Page 5
Date of Designation	Page 5
Archaeology and History	Page 5
Character Analysis	Page 6
Issues	Page 11
Enhancement Opportunities	Page 12
Character Analysis Map	Page 13
Listed Buildings	Page 14
Conservation Area Boundary	Page 14
Conservation Area Boundary Map	Page 15
Article 4 Direction Order	Page 16
Building Conservation Principles	Page 18
Glossary	Page 20

PREFACE

Conservation Areas

- 1 It is widely accepted that the historic environment is important and that a high priority should be given to its conservation and sensitive management. This includes buildings and townscapes of historic or architectural interest. open spaces, historic gardens and designed landscapes, archaeological sites, and ancient monuments. These contribute to the distinctive character of the urban and rural environment, are a valuable part of our heritage and have an important role to play in education, recreation and the wider economy.
- 2 The Planning (Listed Buildings and Conservation Areas) (Scotland) Act 1997 requires that local authorities determine if there are "areas of special architectural or historic interest, the character of which it is desirable to preserve or enhance", and if so, to designate these as conservation areas.

Character Appraisals

- 3 character appraisal is Α an effective tool in defining the character and appearance of conservation areas and their special interest. The appraisal sets out the main characteristics of the identifies where area, enhancement is required and where stronger controls over certain types of development are The appraisal forms necessary. Supplementary Planning Guidance will be and а material consideration in the determination of development proposals.
- 4 Once a conservation area has been designated it becomes the duty of Midlothian Council to pay special attention to the character and

appearance of the area when exercising its powers under planning legislation. Conservation area status means that the character and appearance of the conservation area will be afforded additional protection through development plan policies and other planning guidance that seeks to preserve and enhance the area whilst managing change. This does not mean that development will be prohibited but that should of proposals be an appropriate character, scale and appearance to the area.

Additional Controls

5

- The additional powers automatically conferred bv designation of the conservation area extend only to the demolition of unlisted buildings and to the protection of trees. Minor developments, such as small alterations to unlisted buildings, still do not require consent. The cumulative effect of such changes can greatly erode the character and appearance of the conservation area. Midlothian Council therefore intends to make a Direction under Article 4 of the Town and Country Planning (General Permitted Development) (Scotland) Order 1992 which will bring these small alterations under planning control. This control is set out in greater detail in Sections 32-41. Before carrying out any tree work within the conservation area prior written notice must be given to Midlothian Council detailing the nature and extent of the proposed work and identifying the trees. Failure to notify the Council is an offence under the 1997 Town and Country Planning Act.
- 6 Separate legislation exists with respect to Listed Buildings and Scheduled and Ancient Monuments.

7 The character appraisal is important to the formulation and information of planning policy and proposals for the protection conservation, and positive management of the natural and built heritage. Management is achieved through non-statutory and statutory planning policy, enhancement schemes and Article 4 Direction Orders.

National Guidance

- 8 National Planning and Policy Guideline 18: Planning and the Historic Environment requires conservation area character appraisals to be prepared when local authorities are reconsidering existing conservation area designations, promoting further designations formulating or enhancement schemes. Article 4 Direction Orders will not be confirmed by the Scottish Ministers unless character a appraisal is in place (NPPG18, 1999, para 40).
- 9 Planning Advice Note PAN 71: Conservation Area Management complements existing national policy and provides further advice on the management of conservation areas.

Statutory Policies

10 The Edinburgh and the Lothians Structure Plan 2015 (ELSP) provides the strategic context for development until 2015 and contains a policy (ENV1D) that seeks to protect and enhance the character of conservation Policy areas. ENV1D states development affecting conservation areas or their setting will only be permitted where it can be demonstrated that the objectives and overall integrity

of the designated area will not be compromised, or the social or economic benefits to be gained from the proposed development outweigh the conservation or other interest of the site.

11 The Adopted Midlothian Local Plan (2003) seeks to guide development while protecting the environment. The Plan seeks to protect the character and appearance of the natural and built heritage. Within the Howgate village envelope the Plan envisages no further development other than the development of brownfield / infill land and / or conversion of buildings within the conservation area. The Plan allows for sensitive alteration and/or extension of existing properties in the Conservation Area (RP20). Outwith the built up area, the remaining part of the Conservation Area is covered by the Protection of the Countryside policy (RP1) which limits development, and Areas of Great Landscape Value (policy RP6). Other policies apply, though this will often be dependent upon the nature and location of any development.

HOWGATE CONSERVATION AREA



LOCATION AND POPULATION

12 Howgate (population on completion of current development - approximately 100) lies on the A6094 halfway between the Pentland Hills and the Moorfoot Hills and some two miles south east of Penicuik.

DATE OF DESIGNATION

Howgate Conservation Area was designated by Midlothian County Council on 11 October 1972. Midlothian District Council reviewed the Conservation Area boundary through the Villages and Rural Areas Local Plan and on 28 March 1996 the Conservation Area was re-designated.

ARCHAEOLOGY AND HISTORY

Ancient Monuments

14 There are no Scheduled Ancient Monuments within the Howgate Conservation Area.

History

15 Howgate originated as a farming community, but further developed around the Old Howgate Inn which was the first stage at which the horses were changed on the Edinburgh to Carlisle stage coach route. Latterly the inn became a restaurant and public house until gutted by fire in 1995 when it was subsequently converted to residential accommodation. There was once a brewery: *the strong ale enjoyed a strong reputation locally and was served in elegant conical stemmed glasses.* Today Howgate is a commuter hamlet.

16 Howgate has the cultural interest of being the home of the fictional Howgate carrier in a short story Rab and His Friends published in 1859 by Dr John Brown. In the story James, the Howgate carrier, is master of Rab his faithful dog. Despite an operation, which is attended by the dog, James' wife Ailie passes awav. shortly followed by James and then Rab. demonstrates The story the acceptance of fate with gentleness and warmth, stoicism and dignity, as well as faithfulness to death and beyond. The tale is commemorated in a plaque set into the wall of St Kentigern's tower in Penicuik church yard.

CHARACTER ANALYSIS

Setting and Views

17 Howgate lies comfortably within undulating countryside as this begins to fall towards the valley of the river North Esk. There are occasional attractive views out from the village especially towards the Pentland Hills, views in other directions being largely restricted bv the landform. Throughout the length of the village sequences of views are closed by the curves and undulations of the road but especially by the final upward slopes to both the north and south. The long view approaching the village from the south down the hill is important. The view towards the hamlet from the A6094 to the east is also important for its setting.



Howgate is located in a rural situation.



Views out of the village to the south.

Urban Structure

18 Howgate is a small rural, linear village which has developed sporadically on either side of the busy A6094 roadway. Older individually sited buildings strung out along the roadside are vernacular or Victorian with the former Howgate Inn and the church providing focal points. Earlier buildings are single storey cottages or two storey stone houses frequently harled and most often with slated roofs. The original farm buildings have now been converted to domestic use but retain their agricultural character. Some between-the-wars now houses have become assimilated with the village character. One large gap site has considerable tree cover which adds to the generally leafy appearance of the village. This is located to the east of Howgate Church and to the north of a tributary of the Lead Burn. Some houses are joined, including the startlingly pink colour washed terrace at the southern end.



Howgate Church, a key building in the street scene.

19 In 2006 a new development of houses was added at the north end of Howgate. The houses are harled and slated, most of which are arranged around a village green. Landscaping over time will assist in integrating these with the remainder of the hamlet, while the village green should become an important focal point.



The former Howgate Coaching Inn, a Category B listed building.

20 The focal point of the village from 1743, until it was gutted by fire in 1995, was the Howgate Inn, now converted to housing. Any feeling of centrality that this might have once given to the village has now been greatly reduced. Although the curving and undulating roadway gives interest to the layout the constant traffic on the road detracts considerably from the amenity of the houses. Many buildings have their ridges parallel with the road, but there is also a significant number which have gables at right angles to the road and so both provide interest while helping to enclose views.



Gable end of No13 at right angles to the road forming an important visual stop.

Key Buildings

21 Unlisted buildings are important within conservation areas. They often contribute to the setting of listed buildings as well as to the overall character of the conservation area in their own right.



Bridge over a tributary of the Lead Burn.

22	The following are key	buildings within	the Conservation Area.

The former primary school	Solid stone building of coursed rubble with Dressed quoins and surrounds. Slated roof. Converted to residential use.
No 6 Howgate Village	Traditional L-plan cottage, stone built, slated roof with skews, chimney stacks and octagonal pots. Original sash and case windows and the door have been replaced.

Former Howgate Inn	Two storey 18 th century former coaching inn and later
(Listed Building)	restaurant and public house now converted to residential use. Harled and colour washed walls with slate roof and skewed gable. Former archway built up and window inserted. Two rather over-large rooflights above.
No.13	Two storey traditional three bay house, harled and limewashed. Astragalled windows, the upper three having been raised. Slated roof gables and skews. Panelled door.
No.14 Howgatemouth	Nicely proportioned two storey, three bay stone house,
(Listed Building)	with gables and skews. Forecourt area enclosed by stone farm building with new pantiled roof set at right angles to the road. Doocot in the gable facing the road. Slated roof. Boarded door. Lintol in garden wall inscribed 1734. Together with the garden walls, this all makes a pleasant composition.
Howgate Church	Late 19 th century, stone built with slated roof. Strong gable frontage, surmounted by a cross, facing, although slightly set back from, the road. Nonetheless a dominant building in the street scene. Round headed, diamond pane windows, and Romanesque doorway.
No.24 Former Manse	Harled and whitewashed gable with chimney stack dominant on the southern approach. The remainder of the house in coursed dressed stone. Three bays with timber and glazed porch. Slated roof with skew to south gable only.
No.25	Two adjoining houses, each of three bays. Pink washed rubble with sash and case windows. Gable ends with skews and chimney stacks. Separated by a large gap site from the remainder of the hamlet, they occupy a conspicuous site at the curve of the road. Some renovation is required.

Architectural Character

23 Building Types and Use. Buildings are a loose arrangement of mainly individually sited vernacular cottages and other dwellings. The original farm buildings have now been converted solely for domestic use but retain their agricultural Buildings character. are vernacular, invariably sandstone with slated roofs and are frequently harled and colour washed. This limited palette of materials together with the human scale and good proportions of the buildings gives considerable coherence to the village



Variation in colour of sandstone.

There are also a number of interwar bungalows that the passage of time has absorbed into the overall character of the hamlet. Chimney prominent stacks are and contribute to the street interest. The houses front the pavement or are slightly set back, with low stone walls protecting gardens. These walls are a conspicuous and attractive element throughout the length of the hamlet. Significant buildings within the hamlet are the FORMER PRIMARY SCHOOL BUILDING at the northern end, with the opposite GABLED COTTAGE AT No. 6. Combined, they nicely close the view to the north. The FORMER INN, now

converted to housing, remains a key building together with its adjacent courtyard cottages. No 13 closes the courtyard at right angles to the road forming an important visual stop. Across the road HOWGATEMOUTH No 14, a two-storey, three bay traditional former farmhouse with its barn at right angles to the road forms a pleasant composition. The CHURCH immediately adjacent to the extended village hall - pink again - has presence despite being slightly set back from the road. white-gabled FORMER The MANSE No 24 makes a fitting end stop to the hamlet. Scale, Massing and Composition. The scale is domestic, single or two storey with buildings mostly individually sited. Some houses are joined. Walls are largely rubble sandstone and are plainly detailed. The stone colour varies from brown to a darker red. Certain buildings are harled and colour washed. Doors are plain boarded or panelled, original doors often surviving.



Traditional vertical boarded door.

Windows are mainly timber sash and case but some have been replaced with UPVC. Both door and window openings are in the correct scale and proportion with their buildings and often have dressed stone surrounds, occasionally tooled or chamfered.




Windows on the right are original timber sash and windows on the left have been replaced by UPVC.

> **Roofs** are of natural slate, gabled with skews on the vernacular buildings. One roof is pantiled and one has Rosemary tiles. **Chimney stacks** and pots have usually been retained and give skyline interest.



Natural slate in reducing course towards the ridge.

Rain Water Goods. Some cast iron gutters and down pipes survive. Floorscape is dominated by the tarmacadam road surface and asphalt footpaths with concrete kerbs. Unmade accesses are a natural part of the rural scene. Walls and Fences. Low stone walls fronting gardens are a continuous and attractive part of the street scene. They relate well with the stone parapet walls to the bridge over the burn. Important Spaces. There are no significant spaces although the car park and garden area adjacent to the former Howgate Inn does retain something of the feel of the courtyard that once was there. The new village green, once completed and the planting matured, will also become an important space. Detailed features of this space, such as artwork and landscaping are to be implemented. The new roundabout is a central feature within the street scene. Proper maintenance arrangements for this feature will be made through the planning application process to take account of it's location. Street Furniture. Lighting is by 5m high standard metal columns with standard lanterns. These have been increased in height at the new roundabout. A K6 telephone box is prominently sited in the centre of the village. This was the box designed by Sir Giles Gilbert Scott to commemorate the Silver Jubilee of King George V in 1935 and was the first box to be installed nationwide. Adjacent letter box.



There may be opportunities for enhancement when replacing lighting columns and overhead power lines.



An old K6 telephone box and postal box.

Landscape Character

Topography. There are small-24 scale variations in the topography here, Howgate lying within a gently undulating landscape of fields, some with hedgerows. Farmsteads and small rows of cottages are scattered widely across the surrounding area. Trees and Planting. There are frequently spaces, either open or wooded, between the buildings. Combined with the curve and undulations of the roadway the sequence of buildings, interspersed with the trees and bushes of the gap sites and the gardens, remains pleasantly rural and this forms an important part of the character of the village. The mature group of trees opposite the church and on the other side of the road is the most significant of the green spaces within the village. The line of trees to the west of the church as well as being an attractive landscape element in itself has the additional merit of providing screening and shelter for the new housing development. This tree line is particularly important in the view into the village from the crest of the hill to the south. Grass verges occur in

places. These landscape elements soften the whole appearance of the hamlet integrating it with its countryside.

ISSUES

- 25 Howgate relies for its character on the predominantly vernacular nature of its buildings within a landscape setting. These are of natural materials, principally sandstone (harled or unharled), slate or, in one case, pantiles. They have a pleasing small scale and proportion with appropriate detailing of doors, windows and other elements. The buildings therefore relate naturally to their countryside setting. Means of enclosure, mainly stone walls, are suitable to their setting. The setting of the hamlet within the surrounding countryside is important.
- 26 Maintenance, repair and re-use of existing buildings is the preferred option to redevelopment unless this can be demonstrated to bring substantial improvement to the Conservation Area. In alterations, extensions and new building it is that the existing essential of the hamlet is character respected. Materials for all new building must be of a high quality. A high standard of contemporary design is welcomed provided careful attention is paid to scale, proportions, details and the use of materials, and that these relate to the character of the conservation area. Street furniture should be of an appropriate design, and lighting should be of an standards appropriate height. Any new development should be of a similar low density. Landmarks such as the telephone box and letter box should be retained and vernacular detail should not be lost. The building conservation principles set out in paragraphs 41-48 should be observed.

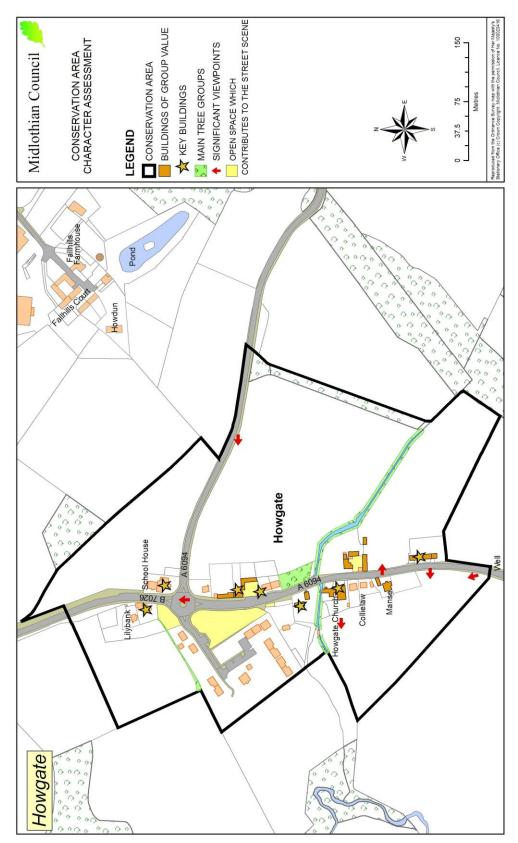
27 Development briefs should be prepared for new development, and planning applications should include a design statement indicating how the proposed development is sympathetic with the character of the conservation area.

ENHANCEMENT OPPORTUNITIES

- 28 Midlothian Council has a duty to draw up proposals for the preservation and / or enhancement of conservation areas. The Council may also take action to secure the repair of unoccupied and unlisted buildings within the conservation area.
- 29 The existing street lighting consists of a mix of lighting columns throughout the village, including a mix in heights. Achieving consistency of

character, colour and scale would be desirable, as is possible within the technical restrictions (e.g. road safety requirements at the new roundabout). Any replacement lighting programme should seek to achieve this constancy. Recent efforts have been made to achieve consistency in the colour of lighting columns by painting them all black. New street signage should also be carefully considered so that it does not detract from the setting. Overhead lines detract from amenity in several parts. When possible these should be placed underground or re-sited more unobtrusively. The terrace at No. 25 would benefit from window repair and a more appropriate choice of colour wash. Boundary walls in certain places require repair as do the walls at the culvert over the burn by the church.

CHARACTER ANALYSIS MAP



LISTED BUILDINGS

30 The following is extracted from the List of Buildings of Architectural or Historic Interest for the Howgate Conservation Area.

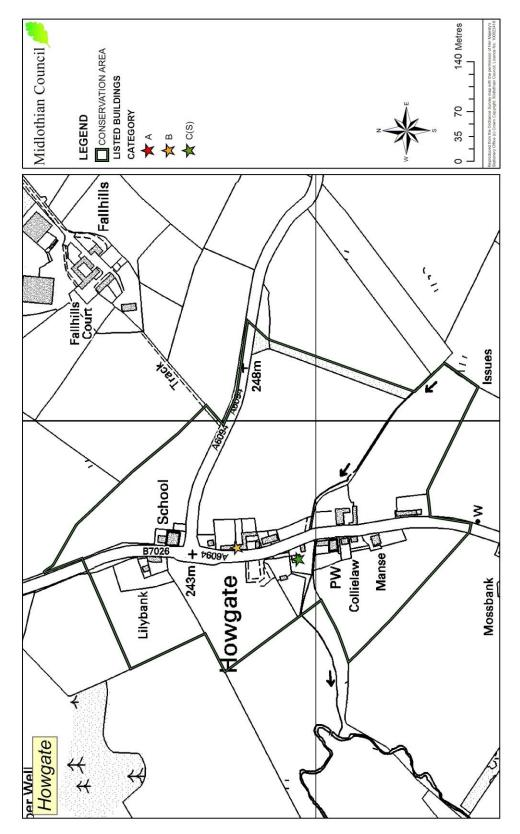
Howgate	Category	Howgate Parish
Old Howgate Inn. 18 th century former coaching inn and later public house. Converted ton residential use. Two storeys high. Harled and colour washed walls with slate roof and skewed gable. Key building.	В	8
Howgatemouth. 18 th century traditional. Two storeys high with three bays. Random rubble, banded courses with slate roof with banded courses and skews.	C	9

CONSERVATION AREA BOUNDARY

31 The Conservation Area boundary includes the whole village. The

undulating fields to the east and west have been included to protect the setting of the village especially as viewed from the A6094.

CONSERVATION AREA BOUNDARY MAP



ARTICLE 4 DIRECTION ORDER

32 By making an order under Article 4 of the Town and Country Planning (General Permitted Development) (Scotland) Order 1992, Midlothian Council may, following approval from the Scottish Ministers, direct that general planning permission granted for certain classes of development through the Order shall not apply within the Howgate Conservation Area. An Article 4 Direction covering the Howgate Conservation Area was made by Midlothian District Council in 1972. This removed a limited number of classes of development form permitted development rights. Midlothian Council now intends to seek the approval of the Scottish Ministers to make a revised Article 4 Direction Order to cover the Howgate Conservation Area for following classes of the development (as defined in the General Permitted Development Order 1992) for the undernoted reasons. The classes of development that will then require planning consent within the Conservation Area are listed below. Such development is not precluded but will then require planning permission. Careful attention will be given to the effect on the Conservation Area of such proposals.

Development within the curtilage of a dwellinghouse (Classes 1, 3 and 6)

33 The cumulative effect of minor inappropriate alterations to traditional buildings, even though each should be small in scale, could lead to the erosion of the character and appearance of the conservation area.

Sundry minor operations (Classes 7 and 8)

34 Traditional means of enclosure to areas, such as walls and fences. are crucial in establishing the character and appearance of a conservation area. Insensitive alterations or unsuitable new means of enclosure could visually damage the conservation area. The use of inappropriate material for the construction of new could visually accesses be damaging.

Caravan sites (Classes 16, 17)

35 A caravan site, however small in scale, carelessly located and inappropriately landscaped will spoil the quality and rural character of the Conservation Area.

Agricultural buildings (Class 18)

36 The Conservation Area includes an area of agricultural activity. Without this control large barns and storage sheds could be erected without planning permission which could significantly adversely effect the character and appearance of the Conservation Area.

Land Drainage Works (Class 20)

37 Land drainage works required for agricultural operations could cause severe damage and detract from views across the landscape surrounding the village.

Forestry buildings (Class 22)

38 Forestry buildings (which could include storage sheds and machinerv enclosures) and operations can have a significant deleterious impact on the setting and character of the conservation prior notification area. А

procedure alone is unlikely to provide sufficient control.

Repairs to private roads and private ways (Class 27)

39 The present appearance of private roads, lanes and paths is predominantly rural and in keeping with the surrounding historic buildings and rural character of the conservation area. Inappropriate repairs to and surfacing of these traditional features (such as the renewal of a track in tarmac and with concrete kerbstones) could have an adverse impact on the visual amenity of the Conservation Area.

Development by statutory undertakers (Classes 38, 39, 40 43 and 43a)

40 Development by statutory undertakers can be contemporary in nature and visually obtrusive. All such development should be controlled and be sensitively sited.

Development by telecommunications operators (Class 67)

41 Telecommunications apparatus could have an adverse effect on the appearance of the Conservation Area.

BUILDING CONSERVATION PRINCIPLES

- 42 Well-designed buildings are evident in all ages and it is their design per se that is the critical factor. No one age has a monopoly of good building design. New building is neither always worse, nor old building necessarily better.
- 43 Building within an historic context requires particular sensitivity. This sensitivity however, may be expressed though a number of different styles the appropriateness of which will depend on both the quality of the design and its relationship to its setting.
- 44 There can be no substitute for the skill of the individual designer. It is possible to apply the "rules" of good design and yet to produce a building that is bland in the extreme.
- 45 A number of design approaches are possible and Conservation Areas can be capable of absorbing a range of these. Diversity can enrich an area and variety is frequently desirable. Design approaches may be broadly categorised under the following headings:
 - PasticheThis is an exact copy of an old building as is possible. To be
successful this relies on excellent knowledge and careful choice of
details.
 - **Traditional** This is often used to follow the local vernacular. Form, materials and detailing are borrowed from the past but are slightly contemporary in style.
 - **Modern** The design is clearly of its time yet is respectful of its context. It may use traditional materials in contemporary manner, or modern materials in historical forms.
- 46 Which of these styles is used will depend upon the skill and philosophy of the architect and patron, as well as the particular setting. In all cases, however, quality of design must be allied to quality of materials.
- 47 As a general rule, old buildings should be conserved as found with original architectural detail respected. It can be hard to replace the design and building quality found in many traditional buildings. Old buildings and their surroundings have a great visual appeal and reinforce local identity. They are of immense importance for education, recreation, leisure, tourism and the wider economy. Equally, well-designed modern development forms an important part of our heritage.
- 48 A very large number of buildings in Midlothian were built in the 18th and 19th centuries. This is certainly the case within the many conservation areas. These buildings exhibit in the main the following characteristics. Which should be respected in all repairs, alterations and new buildings.
 - MasonryMasonry walls are important both in building and as space enclosures.WallsThey contribute to character are difficult to replicate and should
therefore be retained wherever possible. They are commonly of rubble
(random or coursed), occasionally ashlar. Original masonry surface
coverings such as harling should be kept. Pointing should be correctly
carried out. Stone cleaning should only be carried out where an entire
façade is being cleaned and is a demonstrable improvement to the
appearance of a building. Stone cleaning must not harm stonework.

Doors	Original door openings invariably possess the current proportions for a building should be retained to preserve the architectural integrity of the building. Doors themselves should be repaired rather than replaced. Where replacement doors are required these should be replaced in timber or another suitable material. UPVC is incongruous with the historic environment.
Windows	Original window openings invariably possess the correct proportions for a building and should be retained to preserve the architectural integrity of the building. Original mullions should always be retained. Additional window openings should be of an appropriate size and proportion and should not spoil symmetry. Timber sash and case windows and their astragals should almost always be retained. Where replacement windows are required these should be in timber or another suitable material. UPVC is incongruous to the historic environment.
Roofs	Roofs are dominant elements that give a building its profile. Original roof pitches and coverings should be preserved. Chimney stacks and pots should be retained. Dormers are often important features and new dormer windows should be carefully designed to relate to existing in scale, design and materials. Where appropriate consideration should be given to the use of rooflights rather than new dormers which can alter the character of the building. It may be preferable for rooflights and dormers to be located on less visible elevations.
	Conservation-style rooflights, which are smaller and have a lower profile than standard rooflights, should be used in the conservation area.
	Where there are soil vent pipes or extractor vents at roof level consideration should be given to locating these at the rear of the property or on less visible elevations. This will minimise visual impact. Where soil stack or extract vents in the roof cannot be avoided a slate or tile vent is preferable. The vent colour should be matched to the roof.
	The same applies to rooflights and skylights.
Details	 A wide range of details contributes immensely to the character of a conservation area and, if its good appearance is to be retained, these must not be incrementally eroded. The loss of one detail may not make a substantial difference but the loss of many will. Important details include: external guttering and pipework, and finials; stone details including skews, door and window surrounds, cornices, balustrades and other ornamentation.
	Care should be taken to ensure that that all new detailing accurately reflects the scale, material and context of traditional detailing.
Floorscape	Original paving and other floorscapes should always be retained.

- EnclosuresStone garden and field walls, fences and railings add to the overall
character of the conservation area and should be retained.StreetStreet furniture including lampposts, telephone boxes, bins and
- **Furniture** Sheet furniture including fampposts, telephone boxes, only and benches should be retained where original and where new must be in character with the area.
- 49 Further advice on the repair and extension of buildings and the construction of new buildings within the conservation area is available from the Strategic Services Division of Midlothian Council.

GLOSSARY OF TERMS

Abutments	The solid part of a pier or wall against which an arch abuts	Canted	Any part of a building on a polygonal plan
Architrave	The lowest of 3 main parts of entablature. The moulded frame surrounding a door or window.	Capitals	The head of a column, pilaster etc in classical architecture
Archivolts	The continuous architrave moulding on the face of an arch, following its contour	Castellated	Decorated with battlements
Arrises	A sharp edge produced by the meeting of 2 surfaces.	Cat slide	A single pitch roof
Ashlar	Hewn blocks of masonry wrought to even faces and square edges lain in horizontal courses with vertical, fine joints, usually polished on the face.	Classical	Greek and Roman architecture and any subsequent styles inspired by this.
Astragals	A glazing bar for sub-dividing a window into small panes	Coadstone	Artificial cast stone, widely used in the 18 th and early 19 th century for all types of ornamentation.
Balustrad- ing	Short posts or pillars in a series supporting a rail or coping	Coping	A capping or covering to a wall

Barge boards Bartizan	Projecting boards placed against the incline of the gable of a building and hiding the ends of roof timbers A corbelled turret at	Corbelling Corbie or	Brick or masonry course, each built out beyond the one below to support a chimney stack or projecting turret Stepped ends on top of a
	the top angle of a building.	crow stepped gables	stone gable taking the place of a stone cope on a skew.
Bell-cote	A framework on a roof from which to hang bells	Cornice	A moulded projection at the top of an opening or wall.
Bipartite	Double eg bipartite sash windows – 2 sash windows side by side	Corps de logis	A French term commonly used to describe the main building as opposed to the wings or pavilions.
Buttress	A mass of masonry or brickwork projecting from or built against a wall to give extra strength	Coursed stone	Stone laid in horizontal courses
Canopy	A projection or hood over a door, window, tomb, altar, pulpit niche etc	Crenellated	A parapet with alternating indentations and raised portions, for example a battlement.
Cruciform	A cross shaped plan form, for example in a church	Machico- lations	A gallery or parapet projecting on brackets and built on the outside of castle towers and walls (with openings for pouring lead on the enemy)
Dentil	A small square block used in series in Ionic, Corinthian and Composite columns.	Mullion	Vertical member between the lights of a window.
Doric	The earliest of the Greek classical orders of architecture	Mutulated	From mutule – the projecting square block above the triglyph under the corona of a Doric cornice.
Dormer window	Window standing up vertically from the roof.	Nave	The western limb of a church, west of the crossings flanked by aisles.

Drin stone or	A projecting	Οσορ	A double curved line made
Drip stone or hood mould	A projecting moulding to throw off the rain on the face of a wall, above an arch, doorway or	Ogee	A double curved line made up of a convex and concave part pantiles.
Droved	window. An approximately parallel series of grooves in stone	Pantiles	A roofing tile of curved s- shaped sections
	work made by a hammer and bolster		
Eaves	Overhanging edge of the roof.	Parapet	A low wall placed to protect any spot where there is a sudden drop for example a house top
Finial	A formal ornament at the top of a canopy, gable or pinnacle (often in the form of a fleur de lys)	Pastiche	Generally used as a derogatory term to describe a poor copy of an architectural element
Gable	The triangle at the end of a double pitched roof.	Patina	The weathered appearance of a building material
Gable head stack	A chimney stack rising directly form the gable wall of a building	Pediment	a low pitched gable over a portico, door or window
Gothic arched window	A window with a pointed arch	Pepper pot turret	Turret with conical or pyramid roof.
Harling	A thrown wall finish of lime and aggregate.	Pilaster	A shallow pier or column, projecting very slightly from a wall
Hip roof	A roof with sloping ends instead of vertical ends (or piend - Scots)	Plinth	The projecting base of a wall or column pedestal usually chamfered or moulded at the top
Hipped dormer	A window placed vertically in a sloping roof with a sloping roof.	Portico	A roofed space, open or partly closed, forming the entrance and centre-piece of the front of a building
Hopper	The enlarged entrance at the head of a down pipe.	Quoins	The dressed stone at the corner of buildings, usually laid so that their faces are alternatively large and small
Impost	A member in a wall, usually in the form of a projected bracket- like moulding upon which an arch rests.	Rainwater goods	Gutters and down pipes which channel rainwater from the roof of a building.

		a.	
Random	Uncoursed stone	Stucco	A kind of plaster work
rubble	with rough faces.		
Reconstruct-	Artificial stone	Thack stane	Projecting stone on a
ed stone			chimney to cover a thatch.
Reveal	That part of the	Timpany	Gable in the middle of a
	surround which lies	gable	house front generally for
	between the glass or		carrying up the flue and
	door and outer wall		provides a small attic
	surface.		apartment.
Romanesque	The style current	Tempietto	A small temple.
	until the advent of		
	Gothic, origins		
	conjectured between		
	7 th and 10 th centuries		
	AD		
Rusticated	Masonry cast in large	Tooled	Marks made by tooling or
	blocks separated		cutting into stone
	from each other by		C
	deep joints		
Skew putts	The lowest stone at	Traceried	The ornamental
Ĩ	the foot of a skew		intersecting work in the
	built into the wall for		upper part of a window.
	strength, sometimes		
	moulded.		
Skews	Sloping stones	Turret	Small tower, usually
	upstanding above a		attached to a building.
	roof and finishing a		C
	gable.		
Squared	Stones squared and	Vernacular	Nature or indigenous, not
dressed stone	worked to a finished	******	designed or taught
	face		
Street scene	The street seen as a	Vista	View of features seen
2 ii cot scono	whole, defined by its	. 1900	from a distance
	constituent parts e.g.		
	buildings, walls,		
	roads etc		
String course	Intermediate stone	Voussoirs	A brick or wedge shaped
Stilling course	course or moulding	, oussons	stone
	projecting from the		forming one of the units of
	surface of a wall.		an arch
	surface of a wall.		

28 August 2006 Ian J Young